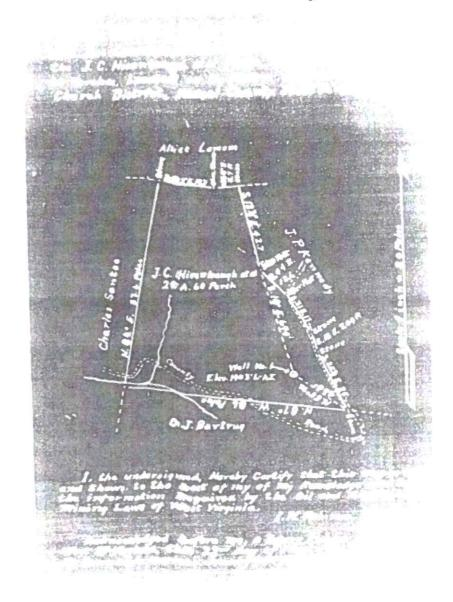


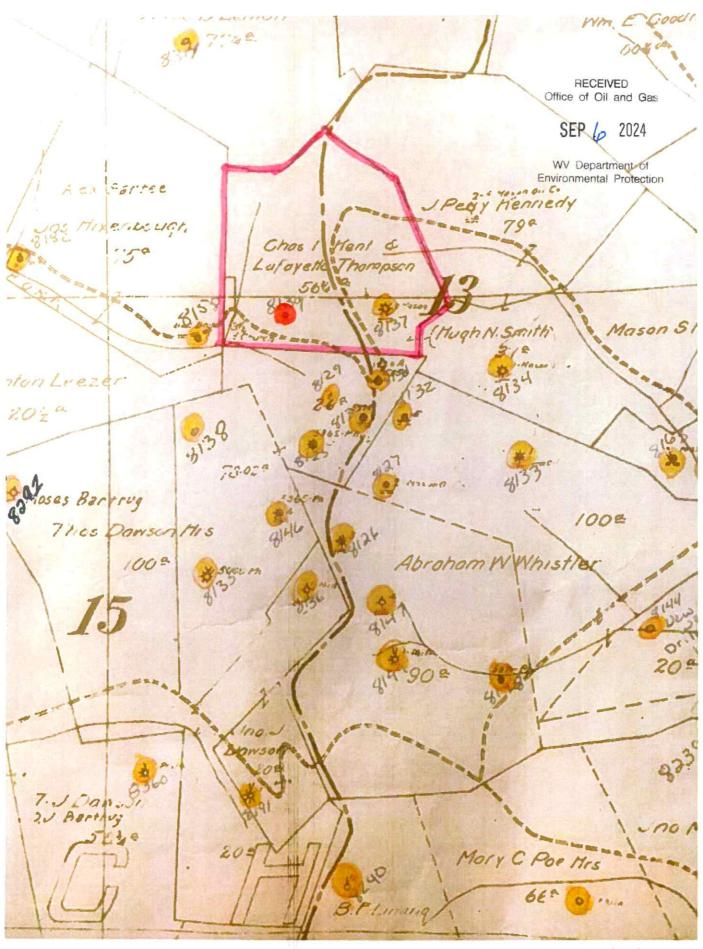
09/20/2024



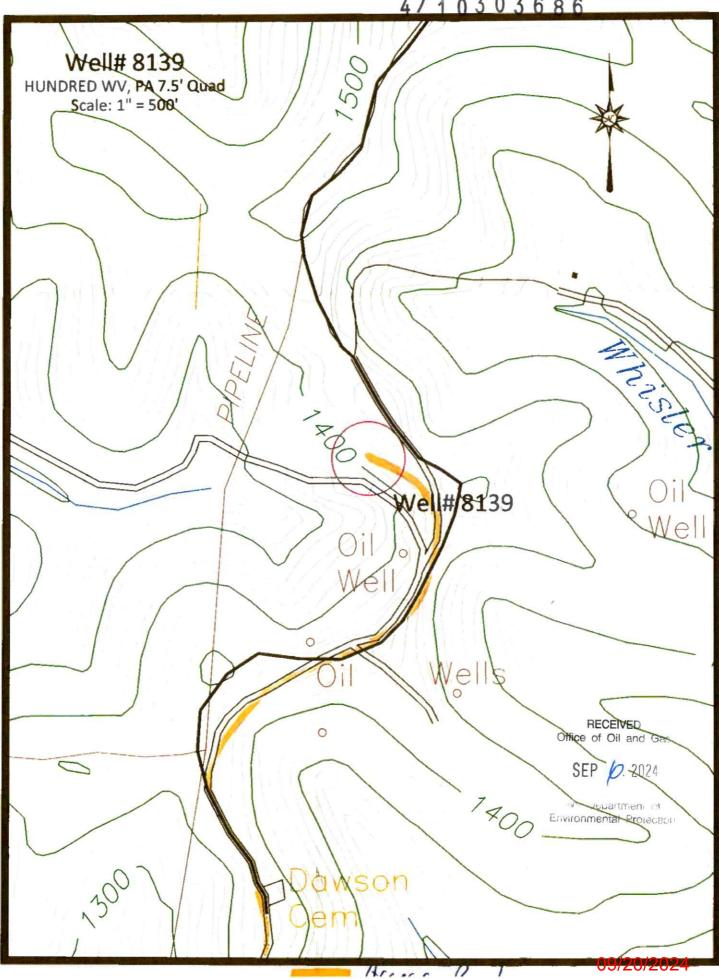
RECEIVED Office of Oil and Gas

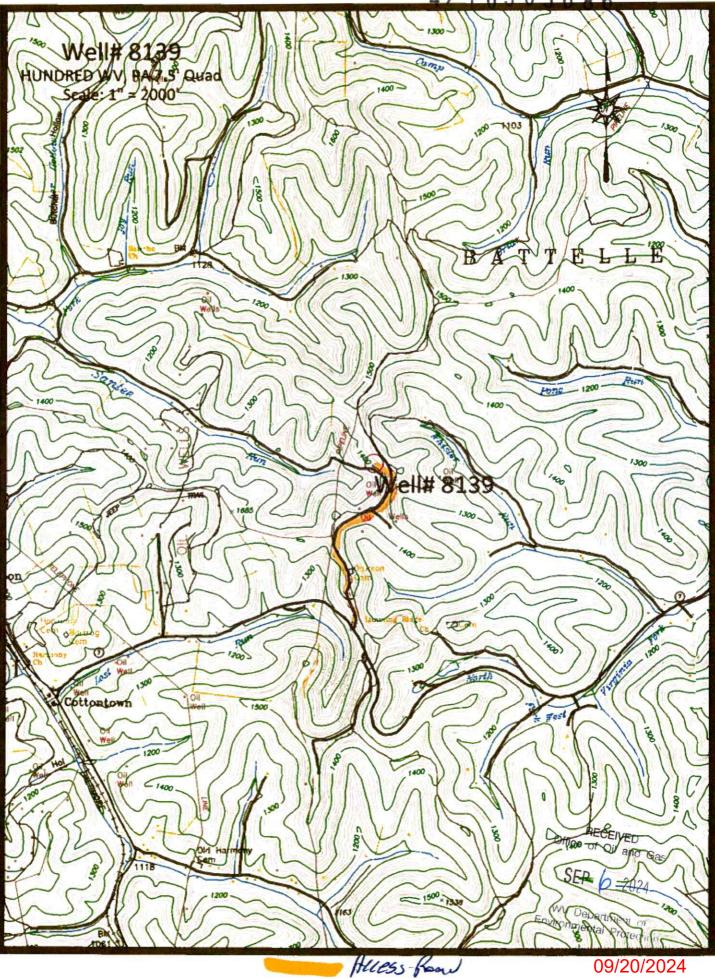
SEP : 6 2024

WV Department of Environmental Protection



09/20/2024







WW-7 8-30-06
West Virginia Department of Environmental Protection Office of Oil and Gas WELL LOCATION FORM: GPS
API: 47-103-30200 WELL NO.: 8139
FARM NAME: J. HIXENBAUGH
RESPONSIBLE PARTY NAME: WEST VIRGINIA LAND RESOURCES INC.
COUNTY: WETZEL DISTRICT: CHURCH
OUADRANGLE: HUNDRED W.VA,PA
SURFACE OWNER: SAMUEL M. & JENNIFER SNYDER
ROYALTY OWNER:
UTM GPS NORTHING: 4,391,425 m
UTM GPS EASTING: 551,488 m GPS ELEVATION: 431 m
<ul> <li>The Responsible Party named above has chosen to submit GPS coordinates in lieu of preparing a new well location plat for a plugging permit or assigned API number on the above well. The Office of Oil and Gas will not accept GPS coordinates that do not meet the following requirements: <ol> <li>Datum: NAD 1983, Zone: 17 North, Coordinate Units: meters, Altitude: height above mean sea level (MSL) – meters.</li> <li>Accuracy to Datum – 3.05 meters</li> <li>Data Collection Method: Office of Oil and Gas</li> </ol> </li> </ul>
Real-Time Differential SEP 6 2024
Mapping Grade GPS X: Post Processed Differential WV Department of
Real-Time Differential       Environmental Protection         4.       Letter size copy of the topography map showing the well location.         I the undersigned, hereby certify this data is correct to the best of my knowledge and belief and shows all the information required by law and the regulations issued and prescribed by the Office of Oil and Gas.         AUGUST 29, 2024
Signature Title Date

09/20/2024